

Food and Agriculture Organization of the **United Nations** 

## SOUTH SUDAN WEEKLY WEATHER FORECAST 02-09 April 2025

## Rainfall Forecast 02-09 April 2025

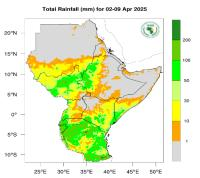


Figure 1 - Total rainfall forecast for 02-09 Apr 25 (Source: ICPAC).

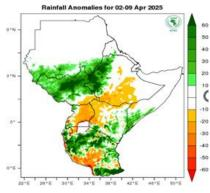


Figure 2 - Rainfall anomalies forecast, 02-09 Apr 25 (Source: ICPAC).

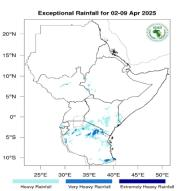


Figure 3 - Exceptional rainfall for 02-09 Apr 25 (Source: ICPAC).

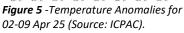
Figures 1 above indicates moderate rainfall of 50-200mm (colored green) expected in most parts of central to eastern South Sudan such as Yambio, Nzara, Ezo and Tambura in Western Equatoria, Lakes, Unity, most of Upper Nile, most Tereka and parts of Juba in Central Equatoria State, northern parts of Jonglei and Pibor Administrative Area, while Light rainfall (less than 50 mm-colored orange) expected over most parts of South Sudan. Figure 3 above indicates that no exceptionally heavy rainfall is expected in South Sudan.

In terms of rainfall anomalies (Figure 2), more than usual rainfall (colored green) is expected in most parts of South Sudan

## Stress Index : 2025-04-03 ture (C) for 02-09 Apr 2025 15°N 10°N 5°N 0° 5°S 5°S 10% 30% 3500 40°E 45°E 35°E 40°E Figure 4 - Mean temperature forecast for 02-Figure 5 - Temperature Anomalies for Figure 6 - Heat Stress Index: - 2025-04-03

**Temperature Forecast for 02-09 April 2025** 

09 Apr 25 (Source: ICPAC).



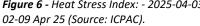


Figure 4 above indicates that high temperatures of more than 32°C (colored red) are expected over Renk and Melut in Upper Nile State and central parts of Kapoeta East in Eastern Equatoria State, while moderate to high temperatures of 20-32°C (colored orange) are expected over most parts of South Sudan and the rest of South Sudan. Figure 6 above indicates elevated heat stress levels are expected in most parts of South Sudan.

According to temperature anomalies (Figure 5), warmer than usual temperatures (colored orange) are expected over northwestern to western and southernmost parts of South Sudan, while cooler than usual temperatures (colored blue) are expected over eastern South Sudan.

Source: 1 https://www.icpac.net/weekly-forecast/

Visit the CLIMIS Portal: http://www.climis-southsudan.org

View Rain Gauge Data on the CLIMIS Portal: http://www.climis-southsudan.org/agromet/rainfall\_data

For more details, contact FAO South Sudan: FAO-South-Sudan@fao.org

This weather bulletin is derived from ICPAC weekly updates and funded by FAO South Sudan's projects, including the Program to Build Resilience for Food and Nutrition Security in the Horn of Africa (funded by the African Development Bank), the Emergency Locust Response Program and Resilient Agricultural Livelihoods Project (funded by the World Bank), and funding from the Norwegian and Swiss governments.